Taneytown Planning Commission

James Parker Chairman James Wieprecht Ciry Manager Darryl G Hale Director of Planning and Zoning

Commission Members Christopher Tillman Bradley Brown Bill Isenberg Dan Myers Barry Gamer

AGENDA TANEYTOWN PLANNING COMMISSION MARCH 25. 2024 7:30 PM

Meeting Opening: Pledge, Roll Call

Jim Parker, Chairman, Planning Commission

Review and Approval of Minutes from February 26, 2024

Delegations and Action Items.

-Taneytown Auto Parts. Pat Small. 11 Franklin Street. Requesting a site plan waiver.

-Taney View. Minor subdivision. Jeff Zigler, CLSI Engineers and Surveyors. Requesting final minor subdivision

approval.

-Taneytown Elementary School Pre-Kindergarten and Kindergarten Addition. Austin Hancock, Civil Engineer

-Taneytown Elementary School Pre-Kindergarten and Kindergarten Addition. Austin Hancock, Civil Engineer

-Taneytown Elementary School Pre-Kindergarten and Kindergarten Addition. Austin Hancock, Civil Engineer

Ordinances and Agreements for Review

Planning and Zoning Report

Darryl Hale, Director of Planning and Zoning

Discussion of Active Projects

Active Site plans

Taneytown Elementary School PreK and Kindergarten Addition

Evapco 3rd Amended Site Plan Memorial Park Expansion

Recovery 180 Storage Today Taneytown Supply

Evapco Allendale Lane Parking Lot

Active Subdivisions

Mountain Brook Taney View Gamet Ridge

Construction Phase Projects

Bollinger Park Sheetz Evapco

The Georges On York

Meade's Crossing phases I, IA, 2A, 2B

Tannery Barn FP Duffy addition

Legal Update

Jay Gullo, City Attorney

County Update

Tiffany Fossett, Carroll County Planning Liaison

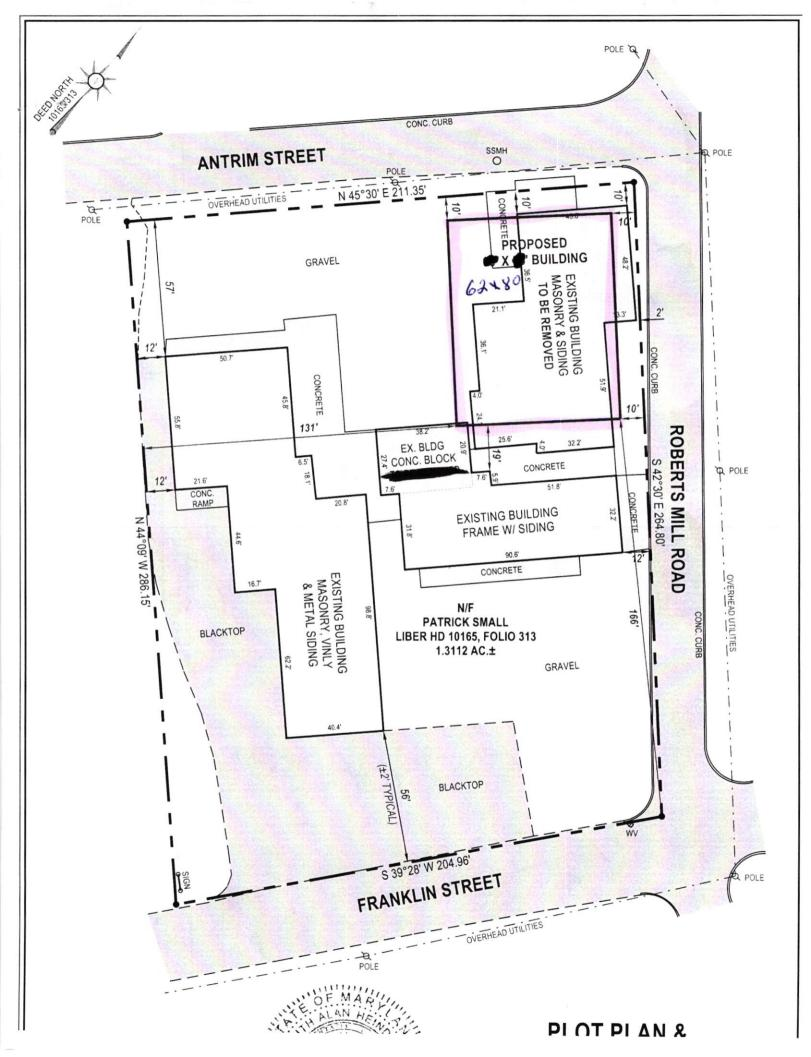
Old Business

New Business

-Discussion on Open Meetings Act


Adjournment

To view live streaming of the meeting go to http://www.youtube.com/c/TaneytownMD. Persons with questions regarding this meeting may call 410-751-1100 or visit news and events at www.taneytownmd.gov for further information.



(h + +) . 15 Mary 707 . . .

11 FBi Buildings



Building Specs

Width: 60' Length: 80' Height: 12' Roof Type: Gabled Roof Pitch: 4":12" Post Footing: Perma-Column

Colors

Roof Color: Clay Wall Color: Light Stone Trim Color: Clay Walk Doors: Light Stone Large Doors: Regal White Track: Clay

Interior Panels: Regal White

Interior

Ceiling: None

Walls

F Wall: Enclosed B Wall: Enclosed L Wall: Enclosed R Wall: Enclosed

Roof Options

F Gable Extension: 1' B Gable Extension: 1' L Eave Extension: 1 R Eave Extension: 1

Lean-tos

Windows & Doors

Walk Door Solid Qty: 2 Overhead Panel Door Qty: 4


Item Sizes:

Walk Door Solid: w36' x h76'
Walk Door Solid: w36' x h76'
Overhead Panel Door: w10' x h10'

FBiBuildings.com

(800) 552-2981

11 FBi Buildings



Building Specs

Width: 60' Length: 80' Height: 12' Roof Type: Gabled Roof Pitch: 4":12" Post Footing: Perma-Column

Colors

Roof Color: Clay Wall Color: Light Stone Trim Color: Clay Walk Doors: Light Stone Large Doors: Regal White

Track: Clay

Interior Panels: Regal White

Interior

Ceiling: None

Walls

F Wall: Enclosed B Wall: Enclosed L Wall: Enclosed R Wall: Enclosed

Roof Options

F Gable Extension: 1' B Gable Extension: 1' L Eave Extension: 1 R Eave Extension: 1

Lean-tos

Windows & Doors

Walk Door Solid Qty: 2 Overhead Panel Door Qty: 4


Item Sizes:

Walk Door Solid: w36' x h76'
Walk Door Solid: w36' x h76'
Overhead Panel Door: w10' x
h10'

FBiBuildings.com

(800) 552-2981

11 FBi Buildings



Building Specs

Width: 60' Length: 80' Height: 12' Roof Type: Gabled Roof Pitch: 4":12" Post Footing: Perma-Column

Colors

Roof Color: Clay
Wall Color: Light Stone
Trim Color: Clay
Walk Doors: Light Stone
Large Doors: Regal White
Track: Clay
Interior Panels: Regal White

Interior

Ceiling: None

Walls

F Wall: Enclosed B Wall: Enclosed L Wall: Enclosed R Wall: Enclosed

Roof Options

F Gable Extension: 1' B Gable Extension: 1' L Eave Extension: 1 R Eave Extension: 1

Lean-tos

Windows & Doors

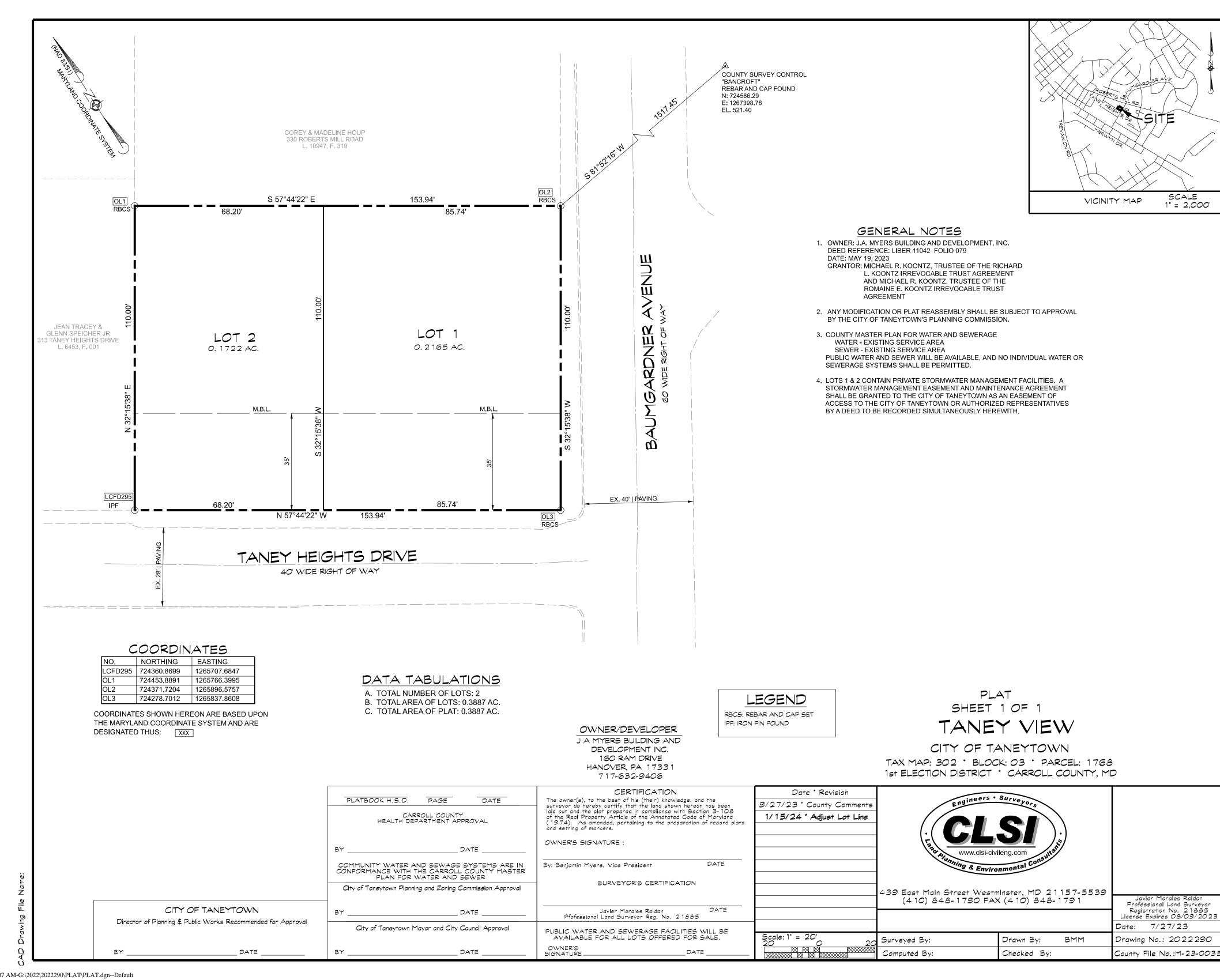
Walk Door Solid Qty: 2 Overhead Panel Door Qty: 4

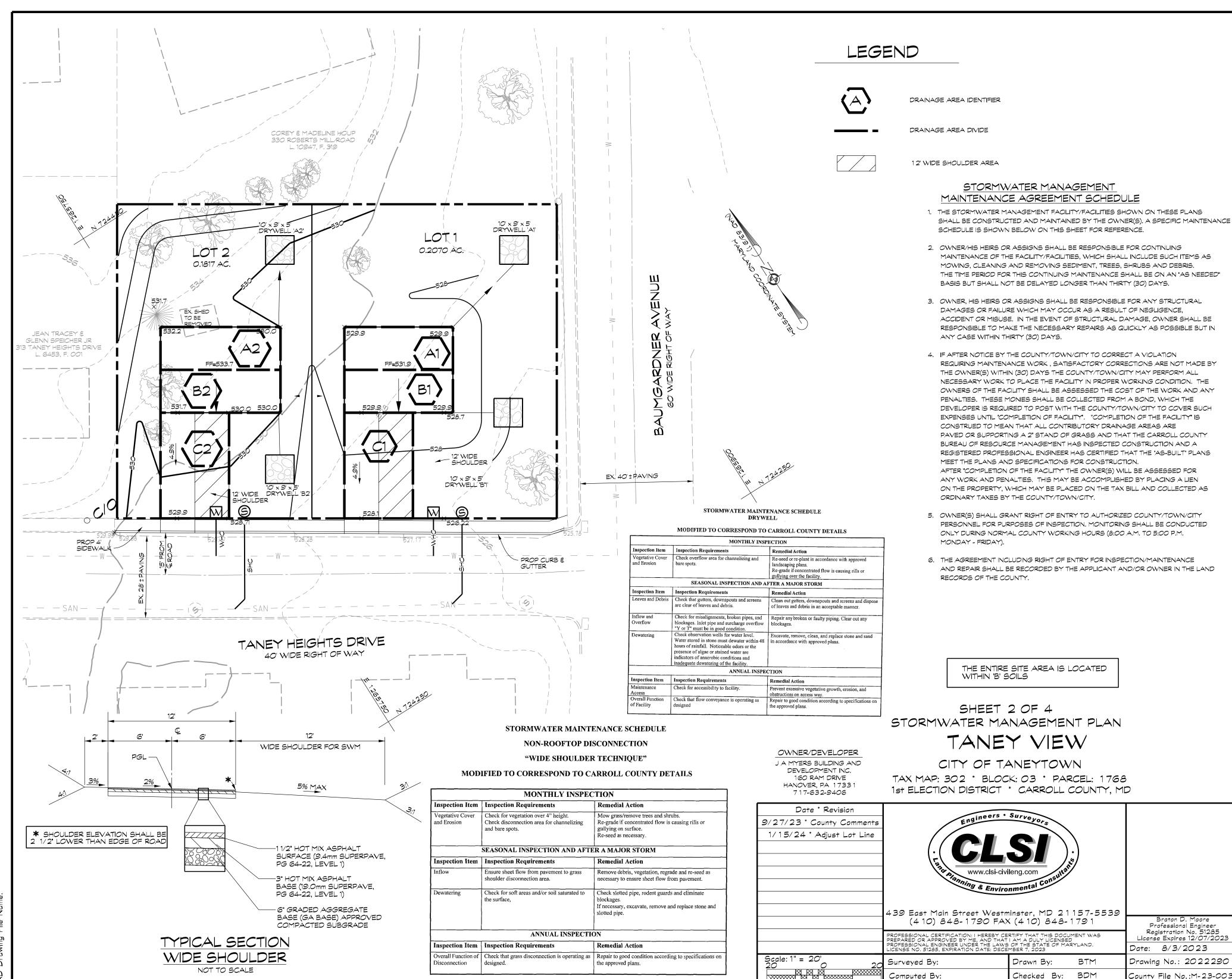
Item Sizes:

Walk Door Solid: w36' x h76'
Walk Door Solid: w36' x h76'
Overhead Panel Door: w10' x h10'

FBiBuildings.com

(800) 552-2981





b-1/15/2024-8:24:54 AM-G:\2022\2022290\PRELIM\SHEET\(02)SWM PLANS.dgn--Default

County File No.:M-23-0035

Professional Engineer Registration No. 51285 License Expires 12/07/2023

Drawing No.: 2022290

Date: 8/3/2023

SWM SEQUENCE OF CONSTRUCTION AND INSPECTION CHART FOR WIDE SHOULDERS LOT # 1

STAGE		CERTIFYING PROFESSIONAL'S APPROVAL		
		DATE	INSPECTING AGENT	
1. DRIVEWWAY AND WIDE SHOULDER(S) GRADED PER PLAN.			CLSI	
2. DRIVEWAY CONSTRUCTED			CLSI	
3. FINE GRADING, TOPSOILING, SEEDING AND MULCHING OF WIDE SHOULDERS AND SUPPORTING SLOPES. FINISH WIDE SHOULDER ELEVATION 2 1/2 INCHES BELOW EDGE OF TRAVEL LANE.			CLSI	
4. ANY DAMAGED AREAS REPAIRED AND 2 INCH STAND OF DENSE GRASS ESTABLISHED OVER ALL DISTURBED AREAS.			CLSI	
5. SIGNED AND CERTIFIED AS-BUILT SUBMITTED TO CITY OF TANEYTOWN WITHIN 30 DAYS OF STEP 4.			CLSI	

* PLEASE NOTIFY CE	ERTIFYING ENGINEER 48 HOURS PRIOR TO COMMENCING CONSTRUCTION
ENGINEER'S NAME:	CLSI
PHONE NUMBER:	(410) 848-1790
ENGINEER'S NAME:	
PHONE NUMBER: _	

	ENGINEER'S APPROVAL		ENGINEER'S APPRO	
STAGE	DRYWELL A1		DRYWELL BI	
	INITIALS	DATE	INITIALS	DATE
I. ONCE THE BUILDING HAS BEEN CONSTRUCTED AND FINAL GRADING IS COMPLETE.				
2. EXCAVATION OF DRYWELL PRIOR TO SAND PLACEMENT. INSTALL FILTER FABRIC ON SIDES ONLY. PLACE PIPE BLOCK IN THE CENTER OF THE DRYWELL PIT.				
3. PLACEMENT OF SAND				
4. PLACEMENT OF WASHED NO. 2/57 STONE AND PIPE				
5. PLACEMENT OF 4" PVC PIPE \$ COMPLETE PLACEMENT OF STONE.				
6. WRAP TOP OF STONE WITH FILTER FABRIC.				
7. INSTALLATION OF ROOF LEADERS. (MAY OCCUR AT ANY TIME BEFORE THIS POINT)				
8. FINE GRADE & STABILIZATION OF AREAS DISTURBED DURING CONSTRUCTION OF DRYWELL				

410 - 848-1790

SWM SEQUENCE OF CONSTRUCTION AND INSPECTION CHART FOR WIDE SHOULDERS LOT #2

STAGE		CERTIFYING PROFESSIONAL'S APPROVAL		
		DATE	INSPECTING AGENT	
1. DRIVEWWAY AND WIDE SHOULDER(S) GRADED PER PLAN.			CLSI	
2. DRIVEWAY CONSTRUCTED			CLSI	
3. FINE GRADING, TOPSOILING, SEEDING AND MULCHING OF WIDE SHOULDERS AND SUPPORTING SLOPES. FINISH WIDE SHOULDER ELEVATION 2 1/2 INCHES BELOW EDGE OF TRAVEL LANE.			CLSI	
4. ANY DAMAGED AREAS REPAIRED AND 2 INCH STAND OF DENSE GRASS ESTABLISHED OVER ALL DISTURBED AREAS.			CLSI	
5. SIGNED AND CERTIFIED AS-BUILT SUBMITTED TO CITY OF TANEYTOWN WITHIN 30 DAYS OF STEP 4.			CLSI	

* PLEASE NOTIFY CERTIFYING ENGINEER 48 HOURS PRIOR TO COMMENCING CONSTRUCTION*				
ENGINEER'S NAME:	CLSI			
PHONE NUMBER:	(410) 848-1790			
ENGINEER'S NAME:				
PHONE NUMBER:				

	ENGINEER'S APPROVAL DRYWELL 'A2' INITIALS DATE II		ENGINEER'S APPROVAL DRYWELL 'B2'	
STAGE			INITIALS	DATE
ONCE THE BUILDING HAS BEEN CONSTRUCTED AND FINAL GRADING IS COMPLETE.				
2. EXCAVATION OF DRYWELL PRIOR TO SAND PLACEMENT. INSTALL FILTER FABRIC ON SIDES ONLY. PLACE PIPE BLOCK IN THE CENTER OF THE DRYWELL PIT.				
3. PLACEMENT OF SAND				
4. PLACEMENT OF WASHED NO. 2/57 STONE AND PIPE				
5. PLACEMENT OF 4" PVC PIPE & COMPLETE PLACEMENT OF STONE.				
6. WRAP TOP OF STONE WITH FILTER FABRIC.				
7. INSTALLATION OF ROOF LEADERS. (MAY OCCUR AT ANY TIME BEFORE THIS POINT)				
8. FINE GRADE & STABILIZATION OF AREAS DISTURBED DURING CONSTRUCTION OF DRYWELL				
	IFY CERTIFYING OR TO CONSTRL		RS	
ENGINEER'S NAME :	CL	- SI		
PHONE NUMBER:	110 919 1700			

STORMWATER MANAGEMENT SUMMARY DATA FOR: WIDE SHOULDER - LOT 1 DRIVEWAY

FACILITY TO BE PRIVATELY OWNED AND MAINTAINED

PHONE NUMBER:

- 2. NON-ROOFTOP DISCONNECT: N-2
- 3. 444 S.F. DRAINAGE AREA (100% IMPERVIOUS)
- 4. WATERSHED: UPPER MONOCACY, 02070009, USE IV-P
- 5. WIDE SHOULDER
- 6. ESDV PROVIDED: 37 CF
- 7. COORDINATES: N 724360; E 1265747

STORMWATER MANAGEMENT SUMMARY DATA FOR: LOT 1, DRYWELL 'A 1'

- 1. FACILITY TO BE PRIVATELY OWNED AND MAINTAINED 2. DRYWELL: M-5
- 3. 675 S.F. DRAINAGE AREA (100% IMPERVIOUS)
- 4. WATERSHED: UPPER MONOCACY, 02070009, USE IV-P 5. STONE RESERVOIR: 10' X 9' X 5'
- 6. ESDV PROVIDED: 134 CF
- 7. COORDINATES: N 724366; E 1265875

STORMWATER MANAGEMENT SUMMARY DATA FOR: LOT 1, DRYWELL B 1

- 1. FACILITY TO BE PRIVATELY OWNED AND MAINTAINED
- 2. DRYWELL: M-5
- 3. 675 S.F. DRAINAGE AREA (100% IMPERVIOUS)
- 4. WATERSHED: UPPER MONOCACY, 02070009, USE IV-P
- 5. STONE RESERVOIR: 10' X 9' X 5'
- 6. ESDV PROVIDED: 134 CF
- 7. COORDINATES: N 724828; E 1265828

STORMWATER MANAGEMENT SUMMARY DATA FOR: WIDE SHOULDER - LOT 2 DRIVEWAY

- 1. FACILITY TO BE PRIVATELY OWNED AND MAINTAINED
- 2. NON-ROOFTOP DISCONNECT: N-2
- 3. 444 S.F. DRAINAGE AREA (100% IMPERVIOUS) 4. WATERSHED: UPPER MONOCACY, 02070009, USE IV-P
- 5. WIDE SHOULDER
- 6. ESDV PROVIDED: 37 CF
- 7. COORDINATES: N 724321; E 1265811

STORMWATER MANAGEMENT SUMMARY DATA FOR: LOT 2, DRYWELL 'A2'

- 1. FACILITY TO BE PRIVATELY OWNED AND MAINTAINED
- 2. DRYWELL: M-5
- 3. 675 S.F. DRAINAGE AREA (100% IMPERVIOUS)
- 4. WATERSHED: UPPER MONOCACY, 02070009, USE IV-P 5. STONE RESERVOIR: 10 X 9 X 5
- 6. ESDV PROVIDED: 134 CF
- 7. COORDINATES: N 724410; E 1265806

STORMWATER MANAGEMENT SUMMARY DATA FOR: LOT 1, DRYWELL 'B2'

- 1. FACILITY TO BE PRIVATELY OWNED AND MAINTAINED
- 2. DRYWELL: M-5
- 3. 675 S.F. DRAINAGE AREA (100% IMPERVIOUS) 4. WATERSHED: UPPER MONOCACY, 02070009, USE IV-P
- 5. STONE RESERVOIR: 10' X 9' X 5'
- 6. ESDV PROVIDED: 134 CF
- 7. COORDINATES: N 724345; E 1265764

SHEET 3 OF 4 STORMWATER MANAGEMENT NOTES AND DETAILS TANEY VIEW

OWNER/DEVELOPER J A MYERS BUILDING AND

DEVELOPMENT INC. 160 RAM DRIVE HANOVER, PA 17331 717-632-9406

TAX MAP: 302 * BLOCK: 03 * PARCEL: 1768 1st ELECTION DISTRICT * CARROLL COUNTY, MD

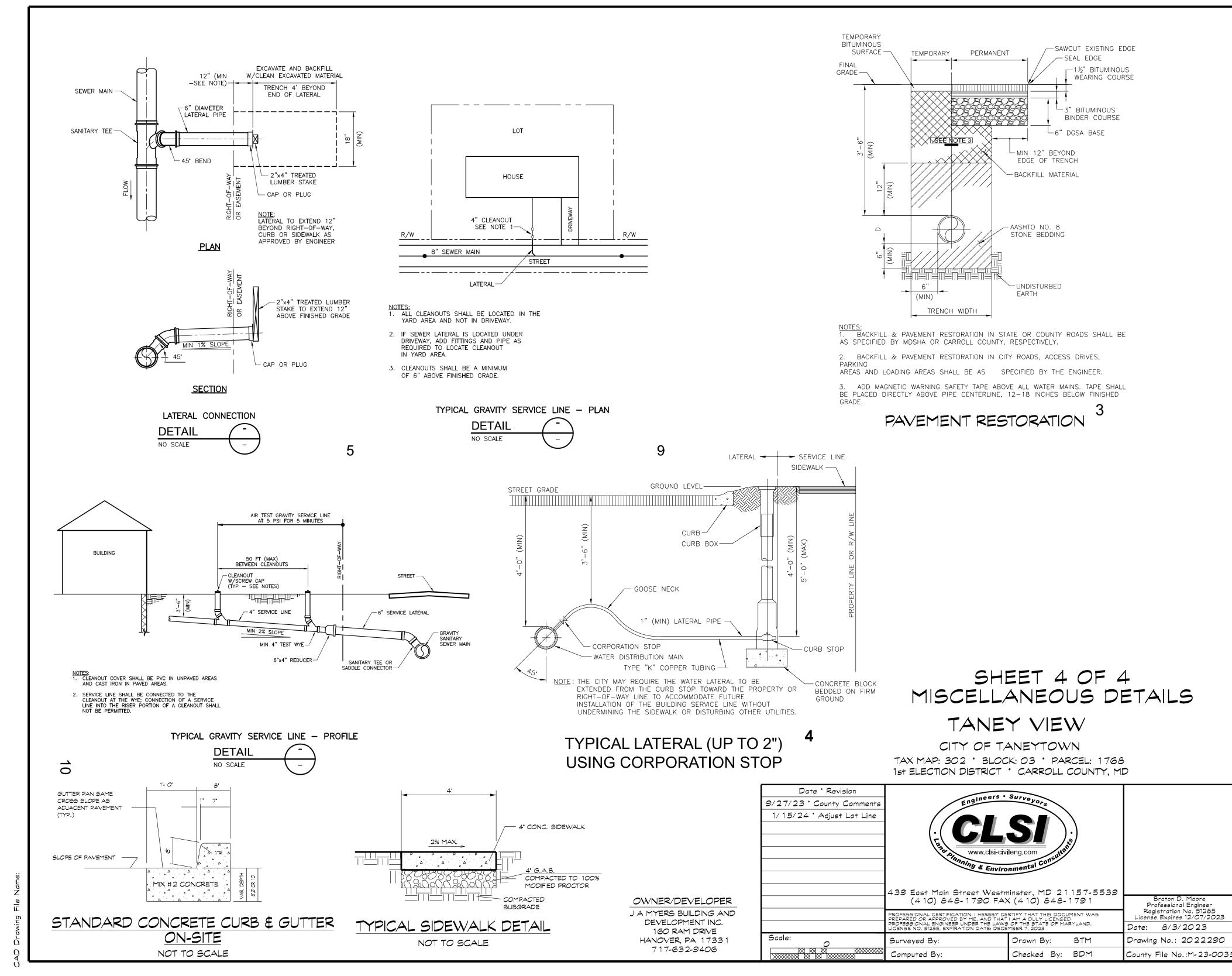
Checked By: BDM

County File No.: M-23-0035

CITY OF TANEYTOWN

Date * Revision	2015	<u></u>		
9/27/23 * County Comments	Engineers .	Surveyors		
1/15/24 * Adjust Lot Line	www.clsi-civi	illeng.com nmental Consultan		
	439 East Main Street Westm (410) 848-1790 FAX			Braton D. Moore Professional Engineer
	RTIFY THAT THIS DOCU I AM A DULY LICENSED OF THE STATE OF MAI MBER 7, 2023)	Registration No. 51285 License Expires 12/07/2023 Date: 8/3/2023	
Scale: 1" = 20'	Surveyed By:	Drawn By:	втм	Drawing No.: 2022290

Computed By:





PROGRESS PRINT NOT FOR CONSTRUCTION

PROFESSIONAL CERTIFICATION
I HEREBY CERTIFY THAT THESE DOCUMENTS WERE
PREPARED OR APPROVED BY ME, AND THAT I AM A
DULY LICENSED PROFESSIONAL ENGINEER UNDER
THE LAWS OF THE STATE OF MARYLAND, LICENSE
NO. 41978, EXPIRATION DATE: 12/20/2023.

CARROLL COUNTY PUBLIC SCHOOLS 100 KINGS DRIVE, TANEYTOWN, MD 21787

PROJECT NO: 631406 REVISIONS
DATE DESCRIPTION

SITE PLAN